# The Humberside Discovery Programme

Mud, Clay and the Great Outdoors





#HumberDiscovery





## Who we are...

 CITiZAN: The Coastal and Intertidal Zone Archaeological Network



- Community driven Archaeology
- Citizen Science
- Country Wide Regional Focus
  - Six differing Discovery Programmes
- One Discovery Programme Officer
- One Community Archaeologist per region

#### Who are we working with?



#### **UNIVERSITIES**

University of Hull
University of York
Bishop Grosseteste University

#### LAN

- Hull Museums
- Active Coast (East Riding Council)
- Local HER managers
- Wildlife Trust's
- East Riding Archaeological Society

Humberside
Discovery Programme
CITIZAN













Council for British Archaeology



## **Our Mission**

- Raise awareness through Heritage sector
- Non-intrusive survey (preserve by record)
- Regular monitoring (for better planning)
- Engage new communities

- New, relevant archaeological data
- Hi-precision survey
- Continued and developing academic connections



## CITIZAN Phase 2 Discovery Programmes Humberside **Liverpool Bay** Mersea Island **East Kent Coast South Devon Rivers Solent Harbours**

## South Landing **Auburn Sands** Earles Dock North Ferriby Cherry Cobb Sands South Ferriby Spurn Head Tetney Marshes Saltfleet Haven Humberside Discovery Programme CITIZAN

## The Outline

Extending from Flamborough Head to Skegness and covering the tidal reaches of the Humber, we work with local communities to explore the area's rich archaeological, historical and natural heritage.

From Palaeolithic landscapes, through Bronze Age forests; the tourist growth of the 18th and 19th centuries through to the First and Second World War Coastal defenses....

#HumberDiscovery

## CITiZAN method

CITiZAN recruit and train volunteers to identify & record threatened coastal archaeology.

Volunteers monitor archaeology, add new sites using the CITiZAN app.

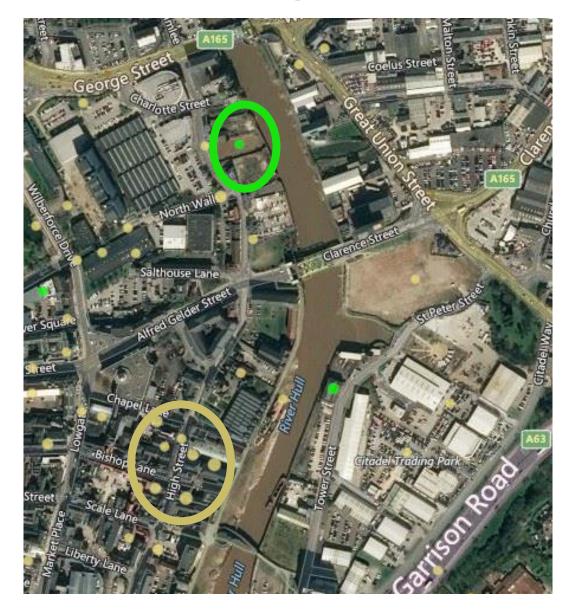



CITiZAN reviews and uploads data to our webmap + App.
Submits to HERs,
Archaeology Data Service
(ADS).



### **BEFORE**

### **AFTER**









# **Past Projects**


Phase 1 - training

- Earle's Shipyard, Hull
- Auburn Farm, Bridlington
- Cleethorpes Submerged Forest

Phase 1 – surveys

- Hessle
- Spurn
- Flamborough

#### Photogrammetry and 3D Digital models



Earle's Shipyard Guided Tour



58





## So far in 2019...

#### Guided foreshore walks @

- South Landing
- Cleethorpes Submerged Forest
- Hull

#### Events/stands @

- Petuaria ReVisited
- WithStock/WithFESTs
- Two Festival of Archaeology day events
- "Discover the Coast with CITiZAN"
   @ HERM

## CITiZAN's Humberside Low Tide Trails

What are Low Tide Trails?







## Plans for 2020

- Barton Foreshore
  - The brick and tile story
- North Ferriby
  - Re-access and investigate
- Spurn
  - Historic foreshore and submerged peat landscape(s)

#### **Further Afield**

- Cleethorpes
- Rimac
- South Landing, Flamborough



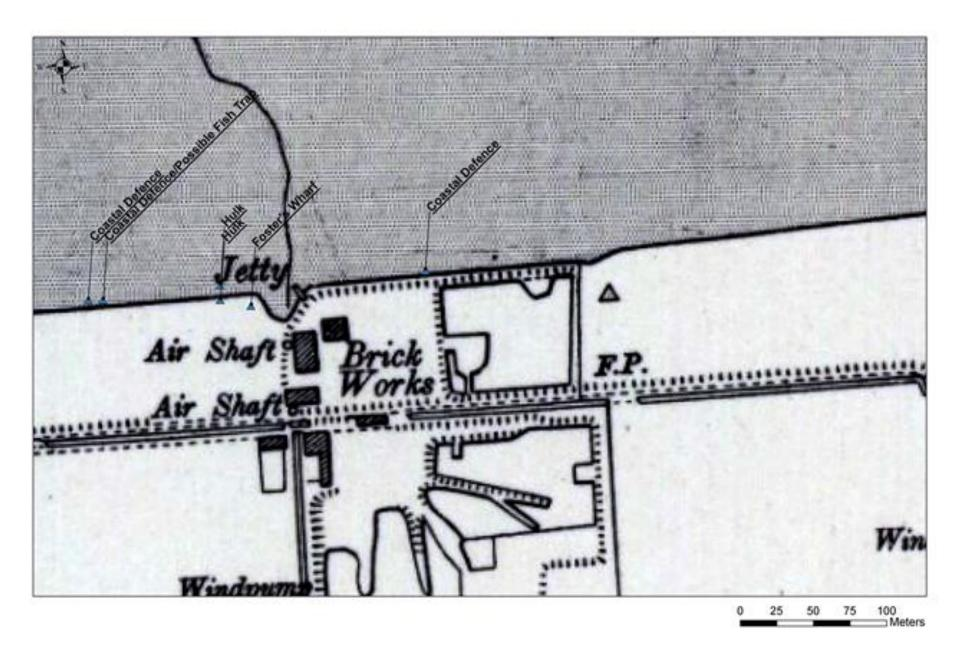
# FOSTER's WHARF/SPENCER's YARD

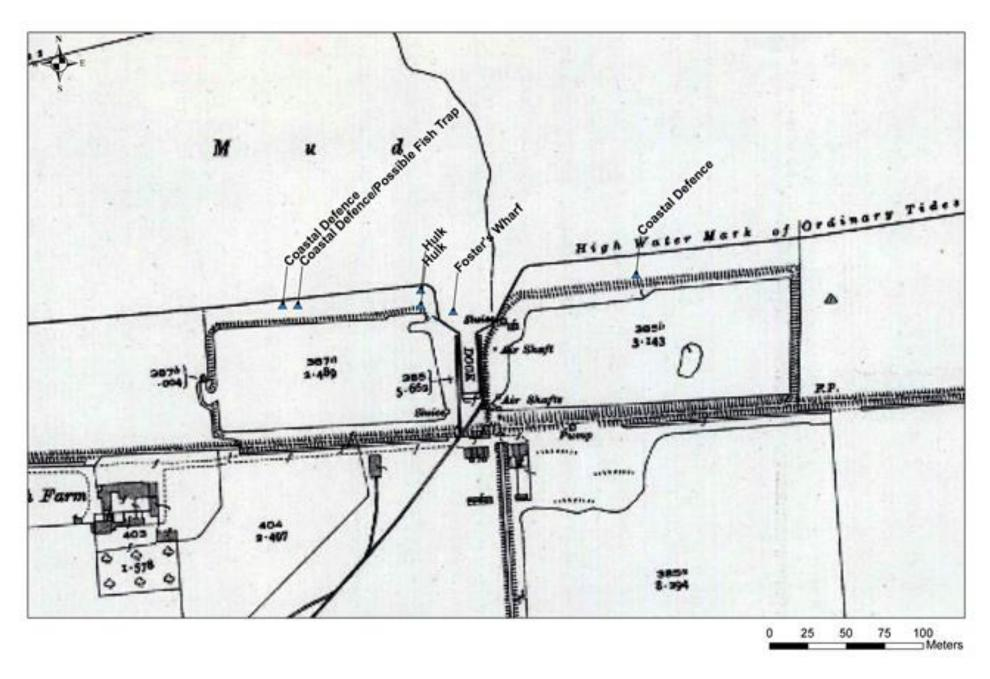














24<sup>th</sup>-26<sup>th</sup> April 2020 FOSTER's WHARF, Humberside Discovery Survey

#### Research Aims

- What/how much remains at Foster's Wharf?
- Can the remains be dated to show changes/continuity at the site?
- How at-risk are the remains in the tidal zone?
- How does the site fit into the wider Coastal Industry of N. Lincs/Barton?

## **ACKNOWLEDGEMENTS**

The Barton and District History Group Specifically, Richard Allison, Paul Laws and Phillipa Wray

Also...

Richard Clarke, Local Historian.

Gordan Kell and all at the Humber Nature Partnership

And

The Waters' Edge Centre, Barton-upon-Humber

# Longer Term

#### Chances for research

- CDP w/ MOLA
- Master Degree w/ Lloyds

## Further developed training with groups and communities

- Home Education Network
- Barton and District History Group



www.citizan.org.uk citizan@mola.org.uk

- f @citizan1
- @intertidal\_arch



